State of California – The Natural Resources Agency DEPARTMENT OF PARKS AND RECREATION Statewide Park Development and Community Revitalization Program of 2018

PROJECT APPLICATION FORM

PROJECT NAME HOLLIS STEWART CHILDRENS PARK				
REQUESTED GRANT AMOUNT	\$350,000.00			
OTHER FUNDING SOURCES	\$0.00			
TOTAL PROJECT COST	\$350,000.00			
PROJECT SITE NAME and PHYSICAL	PROJECT SITE OWNERSHIP			
ADDRESS where project is located	(☑ all that apply)			
(including zip code)	x Owned in fee simple by APPLI			
Hollis Stewart Children's Park	☐ Proposed Acquisition of ☐ x Available (or will be available			
Wrightwood, CA 92397	or easement	e) under a50_year lease		
	☐ TURN-KEY Project			
NEAREST CROSS STREETS PINE AND	CA HWY 2			
COUNTY OF PROJECT LOCATION SAN	BERNARDINO			
APPLICANT NAME (entity applying for the	grant) and MAILING ADDRESS			
WRIGHTWOOD COMMUNITY SERVICES	S DISTRICT PO BOX 218 WRI	GHTWOOD, CA 92397		
AUTHORIZED REPRESENTATIVE as sho	own in Resolution			
Lori Golden General Manager lori@wrig	<u>ghtwoodcsd.org</u> 760-220-8378			
Name (typed or printed) and Title	Email address	Phone		
APPLICATION CONTACT				
Lori Golden General Manager lori@wrig	ghtwoodcsd.org 760-220-83	78		
Name (typed or printed) and Title	Email address	Phone		
GRANT CONTACT For administration of gra	ant if awarded (if different from AUTI	HORIZED REPRESENTATIVE)		
Name (typed or printed) and Title	Email address	Phone		
GRANT SCOPE I represent and warrant that GRANT to complete the items listed in the attaperjury, under the laws of the State of Califor required attachments, is accurate.	ached Grant Scope/Cost Estimate F	Form. I declare under penalty of		
Signature of AUTHORIZED REPRESENTATIVE	E as shown in Resolution Da	te		
Print Name Logi Golden	/	MANAGER		

California State Parks Community FactFinder Report

Project ID: 101861 Coordinates: 34.3605, -117.6353 Date: 2/11/2021

This is your project report for the site you have defined. Please refer to your **Project ID** above in any future communications about the project.

PROJECT AREA STATISTICS

County	San Bernardino
City	Unincorporated
Total Population	1,151
Youth Population	380
Senior Population	204
Households Without Access to a Car	0
Number of People in Poverty	299
Median Household Income	\$45,002
Per Capita Income	\$25,635
Park Acres	29.18
Park Acres per 1,000 Residents	25.35

PROJECT AREA MAP



REPORT BACKGROUND

The project statistics have been calculated based on half mile radius around the point location selected. Only park acres within the project area's half mile radius are reported.

Population and people in poverty are calculated by determining the percent of any census block-groups that intersect with the project area. The project area is then assigned the sum of all the census block-group portions. An equal distribution in census block-groups is assumed. Rural areas are calculated at a census block level to improve results.

Median household and per capita income are calculated as a weighted average of the census block- group values that fall within the project area. More information on the calculations is available on the methods page.

Demographics—American Community Survey (ACS) 5-year estimates 2014-2018; Decennial 2010 Census; the margin of error (MOE) was not analyzed.

Parks—California Protected Areas Database 2020a CFF adjusted (6/2020) - more information at http://www.CALands.org. Parks and park acres area based on best available source information but may not always contain exact boundaries or all parks in specific locations. Parks are defined further in the 2015 SCORP (pg. 4).

Users can send updated information on parks to SCORP@parks.ca.gov





State of California – The Natural Resources Agency DEPARTMENT OF PARKS AND RECREATION COMMUNITY FACTFINDER HANDBOOK FORM

APPLICANTS will sign this Form after completing Steps 1-8 following the FactFinder Handbook available at parks.ca.gov/spp.

I certify that the California State Parks Community Fact Finder Report that was submitted at the time of APPLICATION met the following two requirements:

- ✓ Acreage that should or should not be counted within the PROJECT SITE'S radius has been reported to SCORP@parks.ca.gov. (Step 6)
- ✓ The FactFinder Report was generated with the pin located in the boundary of the PROJECT SITE. (Step 7)

new report with the pin located in the middle of the PRO	OJECT SITE to create the new
half-mile radius and will use the data for purposes of P	roject Selection Criteria 1 and 2
An and a second	2/11/21
AUTHORIZED REPRESENTATIVE Signature	Date

I understand if either of the above requirements were not met, OGALS will generate a

GRANT SCOPE/COST ESTIMATE FORM

Follow the directions starting on page 37

AND REAL PROPERTY AND ADDRESS OF THE PARTY O
ESTIMATED COST
\$200,000.00
\$140,000.00
\$
\$
\$
\$
\$
\$
\$
\$ 340,000.00
\$10,000.00
\$350,000.00
\$350,000.00
\$0.00

The APPLICANT understands that this form will be used to establish the expected GRANT deliverables; all of the RECREATION FEATURES and MAJOR SUPPORT AMENITIES listed on this form must be completed and open to the public before the final GRANT payment will be made. The APPLICANT also understands that no more than 25% of the GRANT amount may be spent on PRE-CONSTRUCTION costs. See the ELIGIBLE COSTS charts starting on page 52 before creating a cost estimate.

AUTHORIZED REPRESENTATIVE Signature

Date

FUNDING SOURCES FORM

Funding Source	Date COMMITTED	Amount
Statewide Park Program GRANT Request	TBD	\$ 350,000-00
		\$
		\$
		\$
		\$
		\$
		\$
		\$
		\$
		\$
		\$
		\$
		\$
		\$
Grand Total All Funding Sources (Estimated TOTAL PROJECT COST)		\$ 350,000.00

The APPLICANT understands that the PROJECT cannot be funded unless the requested GRANT equals the estimated cost needed to complete the PROJECT, or, the requested GRANT plus the total amount of additional COMMITTED FUNDS equals the estimated cost of the PROJECT. If the GRANT is awarded, there will be no need for additional fundraising. The PROJECT must be completed and open to the public before final GRANT payment is processed. If funding sources change from the time of APPLICATION until PROJECT COMPLETION, the APPLICANT understands this form must be updated within 30 days.

AUTHORIZED REPRESENTATIVE Signature

STATE OF CALIFORNIA DEPARTMENT OF PARKS AND RECREATION PROJECT TIMELINE FORM

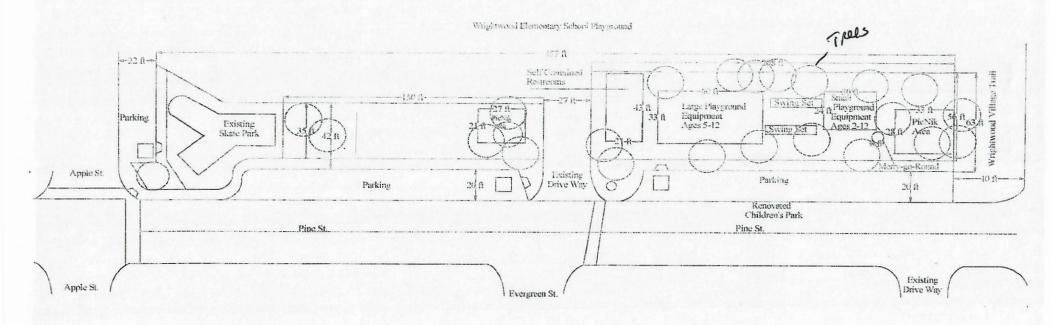
Th ad ad	sks te below list can be justed/reorganized with tasks ded/removed unique to each toject.	START DATE (MM/YY)	END DATE (MM/YY)	responsible for task and contact information	NOTES ABOUT ANY POTENTIAL DELAYS/ISSUES
1.	Appraisal and Purchase Agreement (for ACQUISITION)	N/A	N/A	N/A	N/A
2.	Lease Agreement	02/21	09/21	Wrightwood CSD	
3.	Schematic/concept level design with community-based planning and ADA (Americans with Disabilities Act) considerations	01/21	09/21	CSD	
4.	Site risk assessment for possible contaminants and other complications	N/A	N/A	N/A	
5.	CEQA for the construction scope	02/21	06/21	CSD	
6.	Engineer cost estimate	02/21	04/21	CSD	
7.	Consultation with CONSERVATION CORPS to consider feasibility	02/21	03/21	CSD	
8.	Construction Documents (final design includes the community based planning results)	01/22	06/22	CSD	
9.	Construction Permits	04/22	06/22	Construction Co	
10	Other permits (Note if Department of Toxic Substances Control, Division of the State Architect, US Army Corps of Engineers, or other regulatory permits as	04/22	06/22	Construction Co	

TASKS The below list can be adjusted/reorganized with tasks added/removed unique to each PROJECT.	START DATE (MM/YY)	END DATE (MM/YY)	responsible for task and contact information	NOTES ABOUT ANY POTENTIAL DELAYS/ISSUES
applicable to site, are required)				
11. Construction Bid Package Preparation/start Bid Process	01/22	03/22	CSD	
12. Bid Approval for Construction	03/22	04/22	CSD	
13. Environmental cleanup/remediation	N/A	N/A	N/A	
14. Construction Period	05/22	10/22	Construction Co	Weather conditions
15. Grand Opening/completed for public use with grant completion package (three months before the end of the GRANT PERFORMANCE PERIOD).	10/22	11/22	CSD	
16. Thirty years of operation and maintenance for public use.			CSD	Thirty years beginning with APPROPRIATION DATE

I certify that the above timeline has been created with input from each agency contact listed in the right column above. The agency contacts for each milestone above have reviewed the project concept, including its location and scope, and represent that the time period estimated for the step "is reasonable absent any unforeseen circumstances".

AUTHORIZED REPRESENTATIVE Signature

Date



. . - "

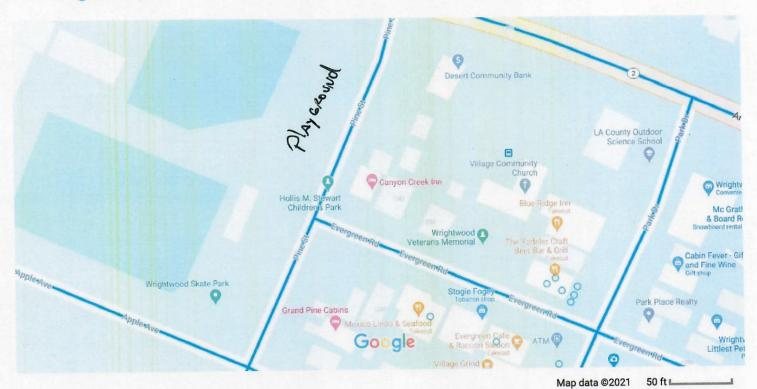
State of California - The Resources Agency **DEPARTMENT OF PARKS AND RECREATION**

COPYRIGHT LICENSE AGREEMENT

COPYRIGHT REGISTRATION NO.

ITEM DESCRIPTION				
Hallis Stewart Play (revised the hereafter called the "Material," a copy of wh	d WRIGHT Wood	SKATE PARK		
Tiercard, cance the Material, a copy of Wi	ilon is attached hereto	as Exhibit A.		
1, Loci Golden	_, am the creator of, a	nd/or have acquired the intellectual		
property rights to the Material, and hereby v	varrant that I have the	authority to issue this license and		
to authorize and release the Material for use	e by the California Dep	artment of Parks and Recreation		
(the "Department") and its designated agen reuse the Material, as the Department deer		ne Department wants to use and		
I hereby grant to the Department an unrestricted, fully paid up, world wide, irrevocable, perpetual license to use, reproduce, distribute, create derivative works, publicly display and perform the Material, in whole or in part, in any manner, for any purpose and in any medium now known or hereinafter invented. This right includes, but is not limited to, the right to copy, publish, distribute, alter and publicly display the Material for education, interpretation, advertising and other purposes consistent with the mission of the Department.				
I understand that I will not receive any money for this license agreement, or for any use described above. I understand that I will retain the copyrights to the Material, but hereby grant an unrestricted license to the Department.				
I release and discharge Department from any and all claims and demands arising out of, or in connection with any use of the Material, including but not limited to, any and all claims of libel, moral rights and invasion of privacy, and/or any claims under the Visual Artists Rights Act. I realize that I cannot withdraw my consent after I sign this form and I realize this form is binding on me and my heirs, legal representatives and assigns.				
I am at least 18 years of age and have the right, ability and authority to enter this binding license agreement.				
AGF	REED AND ACCEPTED			
DATE	BY BY	DATE		
> // - 11	12/21 >			
PRINTED NAME OF PERSON SIGNING PRINTED NAME OF PERSON SIGNING				
PO Cox 218	TITLE	DISTRICT/SECTION		
State of California				
HONE NO. EMAIL	PHONE NO.	EMAIL		
60:220-8378 Lori Christwadesd. arg				
PR 992A (New 3/2003)(Excel 3/28/2003)				

Google Maps



APPLICATION CHECKLIST



Use the checklist below to organize the APPLICATION. Directions and forms for each Checklist item can be found on the page number listed below.

APP	UCATION Item ☑	Application Guide Page Number	Signed by Authorized Representative
M	1. Application Form	Pg. 12	D D
	2. Project Selection Criteria	Pg. 14	N/A
Ø	Community FactFinder Report and Handbook Form	Pg. 33	2
	4. Resolution	Pg. 35	N/A
Z	5. Grant Scope/Cost Estimate Form	Pg. 37	
	6. Funding Sources Form	Pg. 39	
	7. Project Timeline Form	Pg. 42	P
	8. Applicant Capacity	Pg. 45	N/A
	California Environmental Quality Act (CEQA) Compliance Form	Pg. 46	
	10. Project Site Ownership, Acquisition, or Lease	Pg. 48	N/A
Ø	11.Concept Level Site Plan	Pg. 49	N/A
	12.Photos and Copyright License Agreement	Pg. 49	N/A
	13.Project Location Map	Pg. 51	N/A
	14.NON-PROFIT APPLICANT Requirements (only for NON-PROFIT APPLICANTS)	Pg. 51	N/A
	15.CONSERVATION CORPS Consultation Review (optional)	Pg. 51	N/A

process

NA



CEQA Compliance Certification

Grantee: Wrightwood Community Services District	
Project Name: Playground and skatepark expansion	
Project Address: Pine: Apple Weightwood CA 92397	
Is the CEQA analysis complete? ☑ Yes ☑ No	
What document was filed, or is expected to be filed for this project's CEQA analysis	ysis:
Check one) Date complete/expected to be comp Notice of Exemption (attach recorded copy if filed) Notice of Determination (attach recorded copy if filed)	letec
If CEQA is complete, and a Notice of Exemption or Notice of Determination was notifiled, attach a letter from the Lead Agency explaining why, certifying the project has complied with CEQA and noting the date that the project was approved by the Lead Agency.	S
Lead Agency Contact Information	
Agency Name: Wrightwood Community Services District	
Contact Person: Lori Golden	
Mailing Address: PO Box 218 Wrightwood, CA 92397	
Phone: ((760) 220-8378 Email: lori@wrightwoodcsd.org	
Certification I hereby certify that the above referenced Lead Agency has complied or will comply the California Environmental Quality Act (CEQA) and that the project is described i adequate and sufficient detail to allow the project's construction or acquisition.	-
I further certify that the CEQA analysis for this project encompasses all aspects of work to be completed with grant funds.	the
02/23/2021 Lori Golden General Manager	
AUTHORIZED REPRESENTATIVE Date AUTHORIZED REPRESENTAT (Signature) (Printed Name and Title)	
FOR OGALS USE ONLY	
CEQA Document Date Received PO Initials	
ONOE ONOD	

Wrightwood Community Services District

Charting Wrightwood's Destiny for Parks & Rec, Solid Waste and Streetlights
1275 Hwy2, Wrightwood, CA 92397 Mailing Address: POB 218, Wrightwood, CA 92397 Phone: 760 249-3205

February 23, 2021

To Whom It May Concern:

Our project to expand the playground and skatepark complies with CEQA and is exempt due to this is an existing facility (Class 1), a replacement or reconstruction (Class 2), and includes minor alterations to land (Class 4). The project was approved by the Board of Directors of Wrightwood Community Services District on February 2, 2021 at a Regular Board Meeting. The Notice of Exemption was not filed due to a grant application pending approval from the State of California Parks and Recreation Department. Should you have any questions, please feel free to contact me at 760-220-8378.

Sincerely,

Lori Golden General Manager Wrightwood CSD 760-220-8378

State of California – The Natural Resources Agency DEPARTMENT OF PARKS AND RECREATION Statewide Park Development and Community Revitalization Program of 2018

PROJECT APPLICATION FORM

PROJECT NAME HOLLIS STEWART CHILDRENS PARK				
REQUESTED GRANT AMOUNT OTHER FUNDING SOURCES TOTAL PROJECT COST	\$225,000.00 \$0.00 \$225,000.00			
PROJECT SITE NAME and PHYSICAL ADDRESS where project is located (including zip code) Wrightwood Community Building 1275 Hwy 2 Wrightwood, CA 92397	PROJECT SITE OWNERSHIP (☑ all that apply) x☐ Owned in fee simple by APPLICANT ☐ Proposed Acquisition of acres ☐ Available (or will be available) under a30_year lease or easement ☐ TURN-KEY Project			
NEAREST CROSS STREETS PINE AND	CA HWY 2			
COUNTY OF PROJECT LOCATION SAN	BERNARDINO			
APPLICANT NAME (entity applying for the grant) and MAILING ADDRESS WRIGHTWOOD COMMUNITY SERVICES DISTRICT PO BOX 218 WRIGHTWOOD, CA 92397				
AUTHORIZED REPRESENTATIVE as sho Lori Golden General Manager lori@wrig Name (typed or printed) and Title				
APPLICATION CONTACT				
Lori Golden General Manager lori@wrig	ightwoodcsd.org 760-220-8378			
Name (typed or printed) and Title	Email address Phone			
GRANT CONTACT For administration of gra	rant if awarded (if different from AUTHORIZED REPRESENTATIVE)			
Name (typed or printed) and Title	Email address Phone			
GRANT SCOPE I represent and warrant that this APPLICATION describes the intended use of the requested GRANT to complete the items listed in the attached Grant Scope/Cost Estimate Form. I declare under penalty of perjury, under the laws of the State of California, that the information contained in this APPLICATION, including required attachments, is accurate. Signature of AUTHORIZED REPRESENTATIVE as shown in Resolution Date Print Name Title Title Devent May 661				

California State Parks Community FactFinder Report

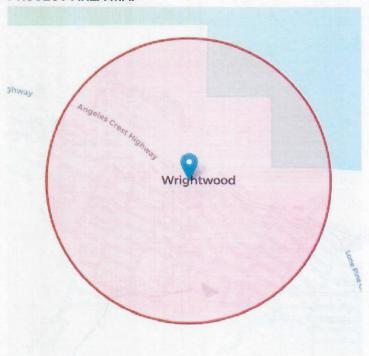
Project ID: 101755 Coordinates: 34.3608, -117.6340 Date: 2/5/2021

This is your project report for the site you have defined. Please refer to your **Project ID** above in any future communications about the project.

PROJECT AREA STATISTICS

County	San Bernardino
City	Unincorporated
Total Population	1,132
Youth Population	372
Senior Population	200
Households Without Access to a Car	0
Number of People in Poverty	295
Median Household Income	\$42,738
Per Capita Income	\$24,794
Park Acres	53.81
Park Acres per 1,000 Residents	47.53

PROJECT AREA MAP



REPORT BACKGROUND

The project statistics have been calculated based on half mile radius around the point location selected. Only park acres within the project area's half mile radius are reported.

Population and people in poverty are calculated by determining the percent of any census block-groups that intersect with the project area. The project area is then assigned the sum of all the census block-group portions. An equal distribution in census block-groups is assumed. Rural areas are calculated at a census block level to improve results.

Median household and per capita income are calculated as a weighted average of the census block- group values that fall within the project area. More information on the calculations is available on the methods page.

Demographics—American Community Survey (ACS) 5-year estimates 2014-2018; Decennial 2010 Census; the margin of error (MOE) was not analyzed.

Parks—California Protected Areas Database 2020a CFF adjusted (6/2020) - more information at http://www.CALands.org. Parks and park acres area based on best available source information but may not always contain exact boundaries or all parks in specific locations. Parks are defined further in the 2015 SCORP (pg. 4).

Users can send updated information on parks to SCORP@parks.ca.gov



SCORP Community FactFinder created by GreenInfo Network <u>www.greeninfo.org</u> in consultation with CA Dept. of Parks and Rec





State of California – The Natural Resources Agency DEPARTMENT OF PARKS AND RECREATION COMMUNITY FACTFINDER HANDBOOK FORM

APPLICANTS will sign this Form after completing Steps 1-8 following the FactFinder Handbook available at parks.ca.gov/spp.

I certify that the California State Parks Community Fact Finder Report that was submitted at the time of APPLICATION met the following two requirements:

- ✓ Acreage that should or should not be counted within the PROJECT SITE'S radius has been reported to SCORP@parks.ca.gov. (Step 6)
- ✓ The FactFinder Report was generated with the pin located in the boundary of the PROJECT SITE. (Step 7)

new report with the pin ocated in the middle of	of the PROJECT SITE to create the new
half-mile radius and will use the data for purpo	oses of Project Selection Criteria 1 and 2
	2/11/2

Date

AUTHORIZED REPRESENTATIVE Signature

I understand if either of the above requirements were not met, OGALS will generate a

GRANT SCOPE/COST ESTIMATE FORM

Follow the directions starting on page 37

GRANT SCOPE ITEMS	
ACQUISITIONS: List each parcel number, acreage, estimated date of purchase, and cost	
DEVELOPMENT: List each RECREATION FEATURE and MAJOR SUPPORT AMENITY	ESTIMATED COST
Renovate parking lot for ADA access	\$100,000.00
Renovate windows in Community Building for energy efficiency	\$10,000.00
Renovate ADA ramp in Community Builling	\$30,000.00
Renovate restrooms for water conservation	\$10,000.00
Renovate flooring in Community Building	\$25,000.00
Construct additional stage area in Vivian Null Park	\$35,000.00
Renovate sprinklers and controllers in park for water conservation	\$10,000.00
Renovate walkways and garden wall in park	\$5,000.00
	\$
Total Estimated Cost for the RECREATION FEATURES and MAJOR SUPPORT AMENITIES (A)	\$225,000.00
Total Estimated PRE-CONSTRUCTION COST (B)	\$0.00
TOTAL PROJECT COST (A+B)	\$225,000.00
Requested GRANT Amount	\$225,000.00
Estimated amount of the GRANT to be charged to PRE- CONSTRUCTION COSTS (cannot exceed 25% of the GRANT)	\$0.00

The APPLICANT understands that this form will be used to establish the expected GRANT deliverables; all of the RECREATION FEATURES and MAJOR SUPPORT AMENITIES listed on this form must be completed and open to the public before the final GRANT payment will be made. The APPLICANT also understands that no more than 25% of the GRANT amount may be spent on PRE-CONSTRUCTION costs. See the ELIGIBLE COSTS charts starting on page 52 before creating a cost estimate.

AUTHORIZED REPRESENTATIVE Signature

2/12/21

FUNDING SOURCES FORM

Funding Source	Date COMMITTED	\$ 225, 000 00	
tatewide Park Program GRANT Request	TBD		
		\$	
		\$	
		\$	
		\$	
		\$	
		\$	
		\$	
		\$	
		\$	
		\$	
		\$	
		\$	
		\$	
Grand Total All Funding Sources		\$	
(Estimated TOTAL PROJECT COST)		225, 860.00	

The APPLICANT understands that the PROJECT cannot be funded unless the requested GRANT equals the estimated cost needed to complete the PROJECT, or, the requested GRANT plus the total amount of additional COMMITTED FUNDS equals the estimated cost of the PROJECT. If the GRANT is awarded, there will be no need for additional fundraising. The PROJECT must be completed and open to the public before final GRANT payment is processed. Infunding sources change from the time of APPLICATION until PROJECT COMPLETION, the APPLICANT understands this form must be updated within 30 days.

AUTHORIZED REPRESENTATIVE Signature

Date

STATE OF CALIFORNIA DEPARTMENT OF PARKS AND RECREATION PROJECT TIMELINE FORM

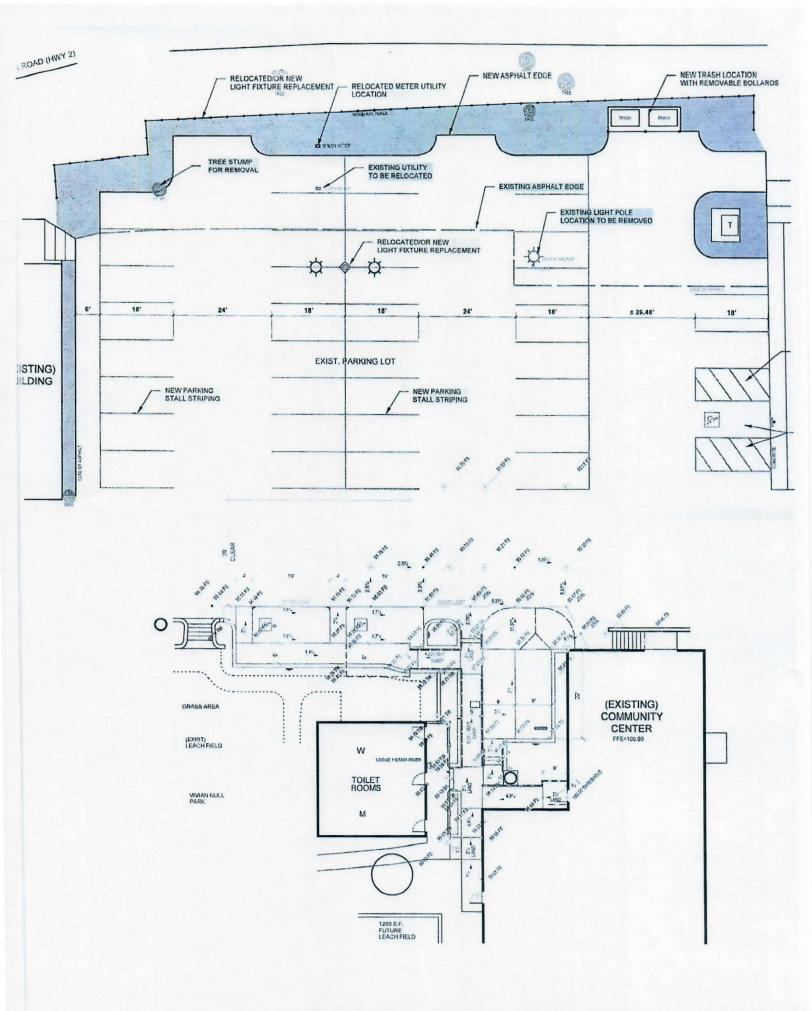
Th ad ad	sks te below list can be justed/reorganized with tasks ded/removed unique to each toject.	START DATE (MM/YY)	END DATE (MM/YY)	responsible for task and contact information	NOTES ABOUT ANY POTENTIAL DELAYS/ISSUES
1.	Appraisal and Purchase Agreement (for ACQUISITION)	N/A	N/A	N/A	N/A
2.	Close of Escrow (for ACQUISITION)	N/A	N/A	N/A	N/A
3.	Schematic/concept level design with community-based planning and ADA (Americans with Disabilities Act) considerations	02/21	05/21	Yegovian Paving	
4.	Site risk assessment for possible contaminants and other complications	N/A	N/A	N/A	
5.	CEQA for the construction scope	02/21	06/21	CSD	
6.	Engineer cost estimate	02/21	06/21	Yegovian Paving	
7.	Consultation with CONSERVATION CORPS to consider feasibility	02/21	03/21	CSD	
8.	Construction Documents (final design includes the community based planning results)	01/22	05/22	CSD	
9.	Construction Permits	04/22	06/22	Construction Co	
10	O. Other permits (Note if Department of Toxic Substances Control, Division of the State Architect, US Army Corps of Engineers, or other regulatory permits as	04/22	06/22	CONSTRUCTION CO	

TASKS The below list can be adjusted/reorganized with tasks added/removed unique to each PROJECT.	START DATE (MM/YY)	END DATE (MM/YY)	responsible for task and contact information	NOTES ABOUT ANY POTENTIAL DELAYS/ISSUES
applicable to site, are required)				
11. Construction Bid Package Preparation/start Bid Process	01/22	03/22	CSD	
12. Bid Approval for Construction	03/22	04/22	CSD	
13. Environmental cleanup/remediation	N/A	N/A	N/A	
14. Construction Period	05/22	10/22	Construction Co	Weather conditions
15. Grand Opening/completed for public use with grant completion package (three months before the end of the GRANT PERFORMANCE PERIOD).	10/22	12/22	CSD	
16. Thirty years of operation and maintenance for public use.			CSD	Thirty years beginning with APPROPRIATION DATE

I certify that the above timeline has been created with input from each agency contact listed in the right column above. The agency contacts for each milestone above have reviewed the project concept, including its location and scope, and represent that the time period estimated for the step "is reasonable absent any unforeseen circumstances".

AUTHORIZED REPRESENTATIVE Signature

Date



State of California - The Resources Agency DEPARTMENT OF PARKS AND RECREATION

COPYRIGHT LICENSE AGREEMENT

COPYRIGHT REGISTRATION NO.

ITEM DESCRIPTION				
Weightwood Community Servicer Distant building Park pictures hereafter called the "Material," a copy of which is attached hereto as Exhibit "A".				
, am the creator of, and/or have acquired the intellectual property rights to the Material, and hereby warrant that I have the authority to issue this license and to authorize and release the Material for use by the California Department of Parks and Recreation (the "Department") and its designated agents. I understand that the Department wants to use and reuse the Material, as the Department deems appropriate.				
I hereby grant to the Department an unrestricted, fully paid up, world wide, irrevocable, perpetual license to use, reproduce, distribute, create derivative works, publicly display and perform the Material, in whole or in part, in any manner, for any purpose and in any medium now known or hereinafter invented. This right includes, but is not limited to, the right to copy, publish, distribute, alter and publicly display the Material for education, interpretation, advertising and other purposes consistent with the mission of the Department.				
I understand that I will not receive any money for this license agreement, or for any use described above. I understand that I will retain the copyrights to the Material, but hereby grant an unrestricted license to the Department.				
I release and discharge Department from any and all claims and demands arising out of, or in connection with any use of the Material, including but not limited to, any and all claims of libel, moral rights and invasion of privacy, and/or any claims under the Visual Artists Rights Act. I realize that I cannot withdraw my consent after I sign this form and I realize this form is binding on me and my heirs, legal representatives and assigns.				
I am at least 18 years of age and have the right, abi agreement.	lity and authority to er	nter this binding lid	cense	
AGREED AN	D ACCEPTED			
BY DATE,	BY		DATE	
> 1/8/1/2	2/1.1			
PRINTED NAME OF PERSON SIGNING PRINTED NAME OF PERSON SIGNING				
ADDRESS PO Box 218	TITLE	DISTRICT/SECTION		
Wrightwood Cr 92397	State of California Department of Parks and Recreation			
PHONE NO. 760-220-8378 Loci@weightwoodsd.off	PHONE NO.	EMAIL		

DPR 992A (New 3/2003)(Excel 3/28/2003)

Google Maps



Map data @2021 20 ft _____



State of California – The Natural Resources Agency DEPARTMENT OF PARKS AND RECREATION

CEQA Compliance Certification

Grantee: Wrightwood Community Services District
Project Name: Community Building and Parking Lot renovation
Project Address: 1275 Hwy 2 Wrightwood, CA 92397
Is the CEQA analysis complete?
What document was filed, or is expected to be filed for this project's CEQA analysis
(check one) Date complete/expected to be complete
Notice of Exemption (attach recorded copy if filed)
□ Notice of Determination (attach recorded copy if filed)
If CEQA is complete, and a Notice of Exemption or Notice of Determination was not filed, attach a letter from the Lead Agency explaining why, certifying the project has complied with CEQA and noting the date that the project was approved by the Lead Agency.
Lead Agency Contact Information
Agency Name: Wrightwood Community Services District
Contact Person: Lori Golden
Mailing Address: PO Box 218 Wrightwood, CA 92397
Phone: ((760) 220-8378 Email: lori@wrightwoodcsd.org
Certification I hereby certify that the above referenced Lead Agency has complied or will comply with the California Environmental Quality Act (CEQA) and that the project is described in adequate and sufficient detail to allow the project's construction or acquisition. I further partify that the CEQA analysis for this project encompasses all aspects of the
I further certify that the CEQA analysis for this project encompasses all aspects of the work to be completed with grant funds.
02/23/2021 Lori Golden General Manager
AUTHORIZED REPRESENTATIVE Date AUTHORIZED REPRESENTATIVE (Printed Name and Title)
FOR OGALS USE ONLY
CEQA Document Date Received PO Initials
ONOE ONOD

Wrightwood Community Services District

Charting Wrightwood's Destiny for Parks & Rec, Solid Waste and Streetlights
1275 Hwy2, Wrightwood, CA 92397 Mailing Address: POB 218, Wrightwood, CA 92397 Phone: 760 249-3205

February 23, 2021

To Whom It May Concern:

Our project to renovate the Wrightwood Community Building and parking lot complies with CEQA and is exempt due to this is an existing facility (Class 1), a replacement or reconstruction (Class 2), and includes minor alterations to land (Class 4). The project was approved by the Board of Directors of Wrightwood Community Services District on February 2, 2021 at a Regular Board Meeting. The Notice of Exemption was not filed due to a grant application pending approval from the State of California Parks and Recreation Department. Should you have any questions, please feel free to contact me at 760-220-8378.

Sincerely,

Lori Golden General Manager Wrightwood CSD 760-220-8378